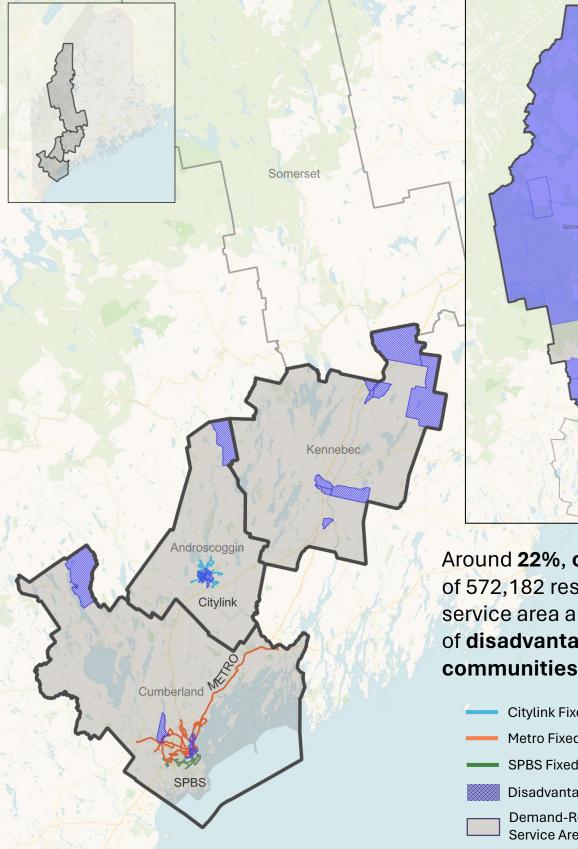
MaineDOT Bus and Bus Facilities Competitive Grant Application FY 2024

# Attachment J

## Justice 40 Maps



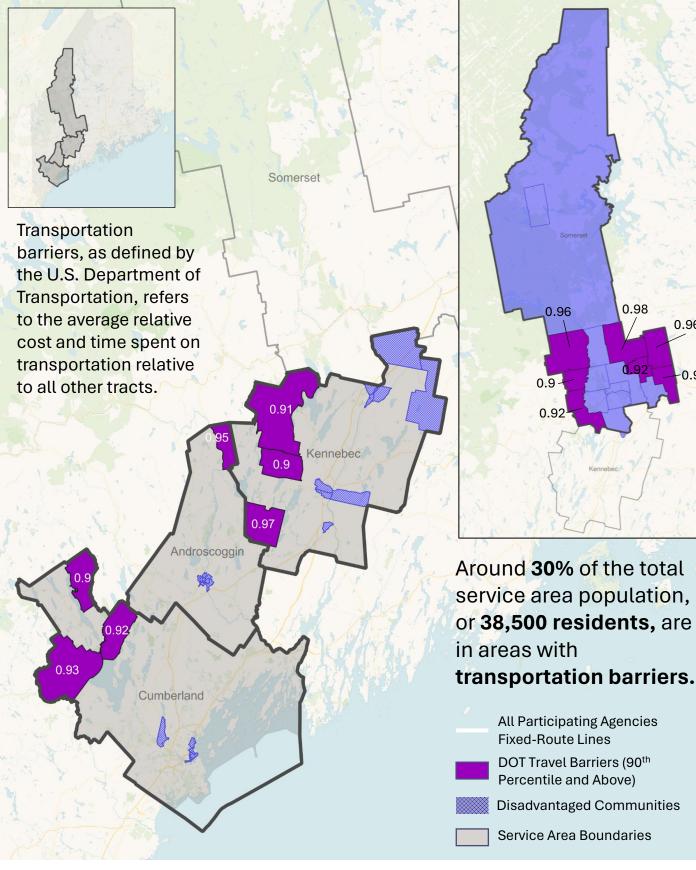
Project Location is defined as the four participating agencies' service areas. KVCAP's demand-response service area is represented by Kennebec and Somerset County boundaries. Source: Climate and Economic Justice Screening Tool data, accessed April 11, 2024

Around 22%, or 125,741, of 572,182 residents in the service area are members of disadvantaged communities.



- Metro Fixed-Route Lines
- **SPBS Fixed-Route Lines**
- **Disadvantaged Communities** 
  - Demand-Response and Service Area Boundaries



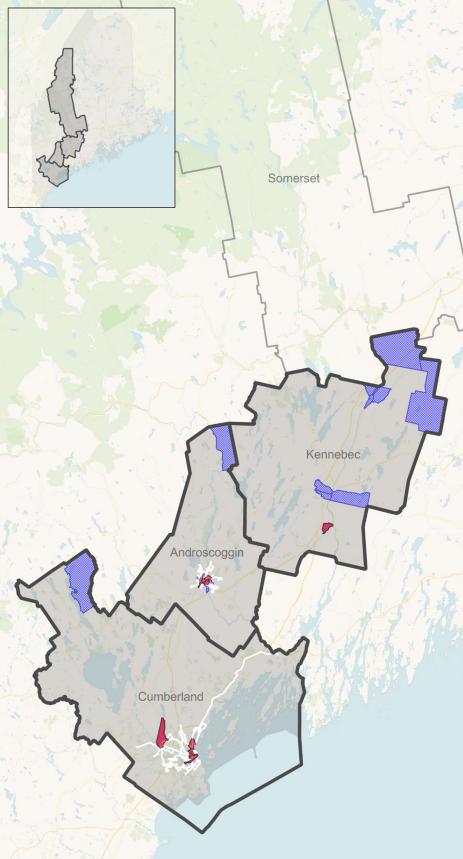


Project Location is defined as the four participating agencies' service areas. KVCAP's demand-response service area is represented by Kennebec and Somerset County boundaries. Source: Climate and Economic Justice Screening Tool data, accessed April 11, 2024



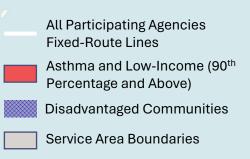
0.96

0.91



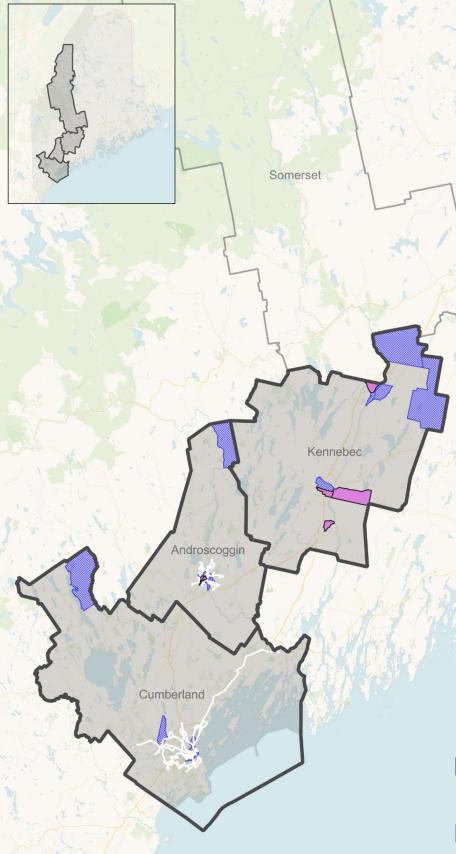
Project Location is defined as the four participating agencies' service areas. KVCAP's demand-response service area is represented by Kennebec and Somerset County boundaries. Source: Climate and Economic Justice Screening Tool data, accessed April 11, 2024

Over 13% of the total service area population, or 75,000 Mainers, are in areas over the 90<sup>th</sup> percentile for asthma and low income.





Page 3 of 4



Project Location is defined as the four participating agencies' service areas. KVCAP's demand-response service area is represented by Kennebec and Somerset County boundaries. Source: Climate and Economic Justice Screening Tool data, accessed April 11, 2024

Around **2.4%** of the total service area population, or **13,800 Mainers**, are in areas over the **90**<sup>th</sup>

percentile at-risk for

### heart disease.

- All Participating Agencies Fixed-Route Lines
- Heart Disease (90<sup>th</sup> Percentage and Above)
- Disadvantaged Communities

Service Area Boundaries



Page 4 of 4